

Governor's Office of Storm Recovery

STATE OF NEW YORK
VILLAGE OF LINDENHURST

NY STATE
CDBG-DISASTER RECOVERY PROGRAM

APPLICATION FOR FUNDING

VILLAGE OF LINDENHURST DRAINAGE IMPROVEMENTS: ROAD RAISING

AUGUST 2017

PREPARED BY

HUNT, GUILLOT, & ASSOCIATES, LLC 24 WHITEHALL STREET 28TH FLOOR NEW YORK, NEW YORK 10004 (646) 797-4993

TABLE OF CONTENTS

General Description Form	1
Supplemental Information	3
Budget/Cost Summary Form	e
CDBG-DR Program Time Schedule	7
Activity Beneficiary Form	8
Vicinity Map	g
Target Area Map	10
Project Site Map	11
Project Description	13
Architect/Engineer's Cost Estimate	17
Disclosure/Update Report	18
Appendices	19
Appendix A	20
Duplication Of Benefits Certification(s)	20
Appendix B:	24
Proof Of Publication Of Public Notice Requesting Public Comment On Submission Of Application For Funding	24
Record Of Public Comments	24
Appendix C:	28
Selected Block Groups And LMI Calculation To Support Activity Beneficiary Form	28

General Description Form

Applicant Name, Address, and Phone Number:	Project Name:
	-
Mayor Michael A. Lavorata	Village of Lindenhurst Drainage
Village of Lindenhurst	Improvements: Road Raising
430 South Wellwood Avenue	
Lindenhurst, NY 11757	IMP.S.932
Phone: (631) 957-7500	
	Project Address:
	6 th Street, Lindenhurst, NY 11757
Applicant's Contact Person Name, Address,	Name, Address, Phone Number and Email
Phone Number, Email Address, DUNS Number,	Address of HGA Administrative Consultant: (if
and SAM CAGE Code Number.	applicable)
Douglas Madlon, Clerk/Treasurer	Bonnie Lafont
Village of Lindenhurst	CDBG Subject Matter Expert, HGA
430 S. Wellwood Ave.	500 Bi-County Blvd., Suite 300
Lindenhurst, NY 11757	Farmingdale, NY 11735
	Phone: (631) 465-9369
(631) 957-7503	Email: <u>blafont@hga-llc.com</u>
dmadlon@villageoflindenhurstny.gov	
	Name, Address, Phone Number and Email
DUNS Number: 06-805-7892	Address of GOSR Project Manager:
SAMS-CAGE Code: 7PW53	
	Sara Chin
	Program Assistant, Community Reconstruction –
	Long Island
	NY Rising Community Reconstruction Program 500 Bi-County Blvd, Suite 300
	Farmingdale, NY 11735
	(631) 414-7420
	sara.chin@stormrecovery.ny.gov
	sara.crim@storrinecovery.ny.gov
Name, Address, Phone Number and Email	National Objective to be Addressed (check one).
Address of Architectural/Engineering Firm:	the second contains the second contains on the second contains on the second contains
, , , , , , , , , , , , , , , , , , , ,	Activities Benefiting Low/Moderate
	Income Persons
	Prevention/Elimination of Slums or Blight
	X Urgent Need
	Not Applicable—Planning
	receptousie riamming

Project Funds	Amount	Source and Status of Funds
CDBG-DR	\$1,165,310.00	CDBG-DR
Local Funds	\$0.00	
Private Funds	\$0.00	
Other State Funds	\$0.00	
Federal Funds (non-CDBG-DR)	\$0.00	
Other Funds	\$0.00	
TOTAL FUNDS	\$1,165,310.00	
Signature (Authorizing Of	ficial) and Date Signed	Typed Name/Title (Authorizing Official)
		Michael Lavorata, Mayor Village of Lindenhurst
Date:		

The cost estimate in this application is less than the cost estimate in the pre-application due to removal of the Road Raising project as a separate CDBG-DR application and the inclusion of project delivery costs requested by the Village of Lindenhurst.

SUPPLEMENTAL INFORMATION

ject	Name: Village of Lindenhurst Drainage Improvements: Road Raising	2
1.	Identify the name, telephone and District # of the State Senator(s)	representing your jurisdiction:
	Name:	Senate District #:
	NYS Senator Phil Boyle (631) 665-2311	District No. 4
2.	Identify the name, telephone number, and District # of the State Reyour jurisdiction:	epresentative(s) representing
	Name:	Representative District #:
	NYS Assemblymember Kimberly Jean-Pierre (631) 957-2087	District No. 11
3.	Identify the U.S. Congressperson representing your jurisdiction and	congressional district number.
	Name:	Congressional District #:
	U.S. Senator Charles E. Schumer	New York State
	U.S. Senator Kirsten Gillibrand	New York State
	U.S. Representative Peter King	District No. 2
4.	Identify the members of your jurisdiction's governing authority.	
	Name:	Member District #:
	Suffolk County Executive Steven Bellone	Suffolk County
	Suffolk County Legislator Kevin J. McCaffrey	District No. 14
	Town of Babylon Supervisor Rich Schaffer	Town of Babylon
	Councilmember Antonio A. Martinez, Deputy Supervisor	Town of Babylon
	Councilmember Thomas Donnelly	Town of Babylon
	Councilmember Jacqueline A. Gordon	Town of Babylon
	Councilmember Lindsay P. Henry	Town of Babylon
	Village of Lindenhurst Mayor Michael A. Lavorata	Village of Lindenhurst
	Village of Lindenhurst Trustee Maryann Weckerle	Village of Lindenhurst
	Village of Lindenhurst Trustee Joan M. Masterson	Village of Lindenhurst
	Village of Lindenhurst Trustee Darrel J. Kost	Village of Lindenhurst
	Village of Lindenhurst Trustee Richard J. Renna	Village of Lindenhurst
	Village of Lindenhurst Justice Hon. John Bopp	Village of Lindenhurst
5.	Target Area Census Tract(s): 361031241022	
6.	Indicate by means of an "x" as to whether the proposed project	t will involve a community-wid
	benefit or a target area(s) and enter the zip code of the project. If a	a target area is involved, enter th
	name(s) and zip code of the target area(s).	

	Name and Zin Code of Target Areas Lindonhurst 11757
	Name and Zip Code of Target Area: <u>Lindenhurst 11757</u> Name and Zip Code of Target Area:
	Name and Zip Code of Target Area:
	Community-wide projects should use the zip code of the location of city hall. Target-area projects should use the zip code of the target area where the majority of the construction funds will be spent (for each target area). If the target area(s) does not have a name, please provide a brief geographical description of the area such as "western portion of the city."
7.	Provide Lat/Long for the Project Location at or near the geographical center: Latitude: 40.668244 Longitude: -73.369632
8.	How many other projects funded with CDBG-DR funds relate to the project: None
9.	Does the project relate to any other project GOSR should be aware? <u>No</u>
10.	Does the project encompass multiple counties:YesXNo
11.	If the proposed project is a "covered project," please provide a narrative describing the "Resilience Performance Standards" to be used in the design/implementation of the project below.
	Not Applicable
12.	If the proposed project is a "covered project," please provide a narrative describing the "Green Infrastructure Project Activities" to be used in the design/implementation of the project below. For the purpose of completing this section, green infrastructure is defined as the integration of natural systems and processes, or engineered systems that mimic natural systems and processes, into investments in resilient infrastructure. "Green Infrastructure" takes advantage of the services and natural defenses provided by land and water systems such as wetlands, natural areas, vegetation, sand dunes, and forests, while contributing to the health and quality of life of those in recovering communities.
	Not Applicable
13.	If the proposed project is a "covered project," please provide a narrative describing the "Transparent and Inclusive Decision Processes" undertaken in selection of the proposed project. Include accessible public hearings and other processes to advance the engagement of vulnerable populations.
	Not Applicable
14.	If the proposed project is a "covered project," please provide a narrative describing the "Long Term Efficacy and Fiscal Sustainability" plans to monitor and evaluate efficacy and sustainability, including how it will reflect changing environmental conditions (such as sea level rise or development patterns) with risk management tools, and/or alternate funding sources, if necessary.
	Not Applicable

15.	If the proposed project is a "covered project," please provide a narrative describing how the project will align with the commitment expressed in the President's Climate Action Plan to "identify and evaluate additional approaches to improve our natural defenses against extreme weather, protect biodiversity, and conserve natural resources in the face of changing climate"
	Not Applicable
16.	Has an amendment to the Action Plan to include this project been submitted to HUD?Yes; _X No;
17.	What is the status of the amendment request? Provide a narrative describing the status of the amendment request. (Include date of submission, date of approval, any requests for additional information, and current status)
	Not Applicable
18.	Is this project receiving FEMA Public Assistance funding:YesXNo
19.	Is this project receiving FEMA Public Assistance 406 Hazard Mitigation Funds: YesXNo Please provide the FEMA Project Worksheet number(s) for this project application: (The FEMA project work sheet number should include the FEMA disaster declaration number in the first four (4) digits and the project worksheet number in the last five (5) digits. A Hurricane Sandy related project with the project worksheet "567" would be entered as "4085-00567)
20.	Is this project receiving FEMA Section 404 Hazard Mitigation funds: YesXNo
21.	Is this project receiving any Army Corps of Engineers funding: Yes X No If yes, please provide the type of funds applied for and application number:
22.	Is this project receiving any Environmental Protection Agency funds: YesXNo If yes, please provide the type of funds applied for and application number:
23.	Is this project receiving any Department of Energy funds: YesXNo If yes, please provide the type of funds applied for and application number:
24.	Is this project receiving any Department of Transportation funds: YesXNo If yes, please provide the type of funds applied for and application number:
25.	Is this project receiving any Department of the Interior fund: YesXNo
	If yes, please provide the type of funds applied for and application number:

BUDGET/COST SUMMARY FORM

PROJECT NAME: Village of Lindenhurst Drainage Improvements: Road Raising

(A) Costs by Activity	(B) CDBG-DR	(C) Other	(D) Total	(E) Source
Acquisition of Real Property	\$0.00	\$0.00	\$0.00	
2. Public Facilities and Improvements	\$1,098,997.00	\$0.00	\$1,098,997.00	CDBG-DR
Rehabilitation Loans and Grants (Hook-ups)	\$0.00	\$0.00	\$0.00	
4. Clearance Activities	\$0.00	\$0.00	\$0.00	
5. Public Services	\$0.00	\$0.00	\$0.00	
6. Other (identify) - Planning	\$0.00	\$0.00	\$0.00	
7. Project Delivery Costs	\$66,313.00	\$0.00	\$66,313.00	CDBG-DR
8. Administration	\$0.00	\$0.00	\$0.00	
TOTAL	* \$1,165,310.00	\$0.00	* \$1,165,310.00	

Architectural/Engineering (A/E) costs must be included in one of the activity costs above.

HUD Matrix Code:

HUD Matrix Code: 03K – Street Improvements

^{*} The cost estimate in this application is less than the cost estimate in the pre-application due to removal of the Road Raising project as a separate CDBG-DR activity and the inclusion of project delivery costs requested by the Village of Lindenhurst.

CDBG-DR PROGRAM TIME SO	SCHEDULE APPLICANT NAME: Village of Lindenhurst Drainage Improvements: Road Raising											
MILESTONES	Q1	Q2	Q3	Q 4	Q 5	Q 6	Q 7	Q 8	Q 9	Q 10	Q 11	Q 12
	07/2017- 09/2017	10/2017- 12/2017	01/2018- 03/2018	04/2018- 06/2018	07/2018- 09/2018	10/2018- 12/2018	01/2019- 03/2019	04/2019- 06/2019	07/2019- 09/2019	10/2019- 12/2019	01/2020- 03/2020	04/2020- 06/2020
Public Facilities and												
Improvements: a. Environmental Review b. Engineering-Design c. Bidding/Award d. Construction e. Closeout												

Provide the following dates: *Required

*ERR Complete Date: 08/30/18
Construction Start Date: 11/01/18

*Construction End Date: 12/30/19

Acquisition/Closing: N/A
Design Complete: 08/30/18

ACTIVITY	Y BENEFI	CIARY FO	RM			
Community-Wide X Target Area 🗆 Limit	Project: Village of Lindenhurst Drainage Improvement Road Raising					
List name of each activity excluding Admin & Acquisition:	1) Public and Impro		2)		3)	
	#	%	#	%	#	%
Persons (total):	1,710					
Total LMI Income:	460	26.90%				
Low Income:	295	17.25%				
Owner (for Rehab activity only, i.e. hookups):						
Renter (for Rehab activity only, i.e. hookups):						
Moderate Income:	165	9.65%				
Owner (for Rehab activity only, i.e. hookups):						
Renter (for Rehab activity only, i.e. hookups):						
Medium Income:	675	39.47%				
Owner (for Rehab activity only, i.e. hookups):						
Renter (for Rehab activity only, i.e. hookups):						
<u> </u>						
Race and Ethnicity		rcent %)	_	rcent %)	_	rcent (%)
White:		95.0%				
Black or African American:		0.9%				
American Indian or Alaskan Native:		0.4%				

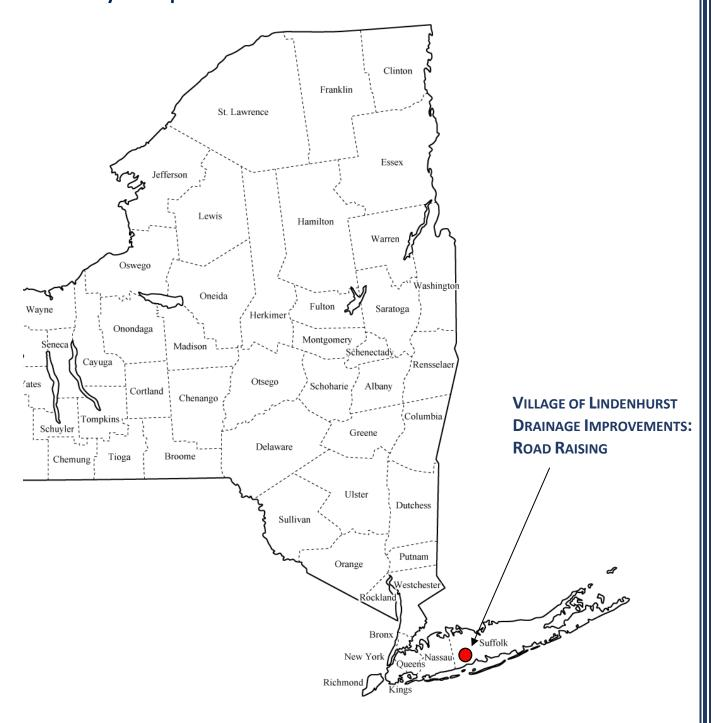
Race and Ethnicity	(%)	(%)	(%)
White:	95.0%		
Black or African American:	0.9%		
American Indian or Alaskan Native:	0.4%		
Asian:	1.2%		
Native Hawaiian or Other Pacific Islander:	0.0%		
Other:	2.6%		
Hispanic or Latino	5.2%		

Data Sources:

Low-and moderate-income persons for area benefit activities were determined using the 2006-2010 American Community Survey.

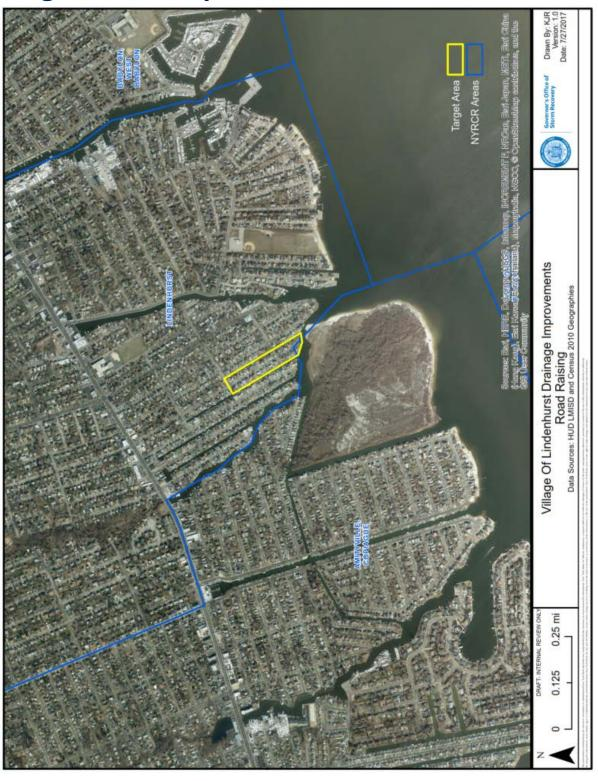
Percentages for race and ethnicity for area benefit activities were determined using the Census 2010 SF-1 100% data, Tables P3-Race and P4-Hispanic or Latino Origin.

Vicinity Map₁



¹ Source: Esri, DigitalGlobe, GeoEye, Earthstar Geographics, CNES/Airbus DS, USDA. Getmapping, Aerogrid, IGN, IGP and the GIS User Community.

Target Area Map²



 $^{^2}$ Source: Esri, DigitalGlobe, GeoEye, Earthstar Geographics, CNES/Airbus DS, USDA. Getmapping, Aerogrid, IGN, IGP and the GIS User Community.

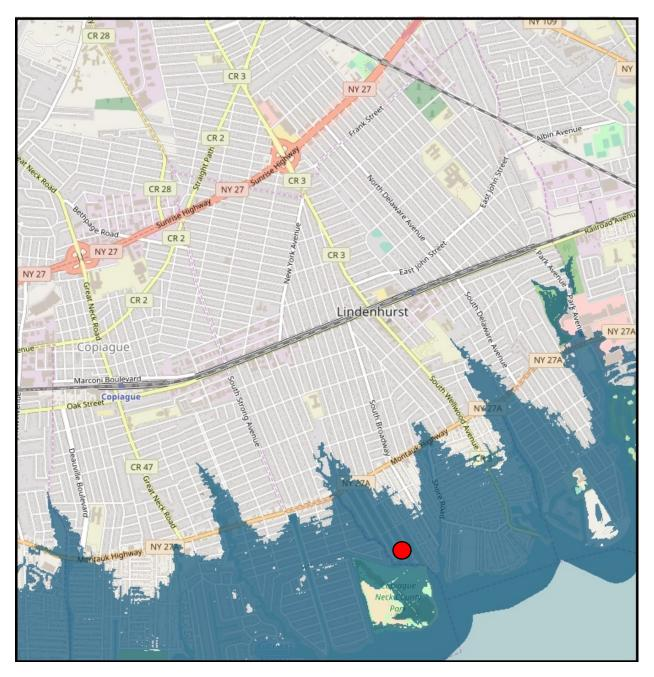
Project Site Map³



³ Village of Lindenhurst NY Rising Community Reconstruction Plan, https://stormrecovery.ny.gov/sites/default/files/crp/community/documents/lindenhurst_nyrcr_plan.pdf, page 78.

Project Site Map⁴

Superstorm Sandy Flood Inundation Map with location of Road Raising



⁴ Source: Map data © OpenStreetMap contributors, CC-BY-SA | FEMA MOTF, https://www.arcgis.com/home/webmap/viewer.html?webmap=307dd522499d4a44a33d7296a5da5ea0.

PROJECT DESCRIPTION: Page 1 of 4

Project Description

For the Lindenhurst Drainage Improvements Road Raising project, the Village of Lindenhurst is requesting \$1,165,310.00 in CDBG-DR funds to raise a portion of South 6th Street approximately 550 LF from house number 869 to the end of the road at Strong's Creek. South 6th Street experiences constant flooding due to storm events, tidal influences and an undersized drainage system. The majority of the roadway is below an elevation of four feet above sea level.

This project will consist of raising a portion of the roadway 12 to 24" to a minimum elevation of 6 feet above sea level and may involve ancillary improvements including sidewalks, curbs, pavement and drainage system improvements. The project will help to ensure that the approximately 108 residents in the neighborhood are safer and more resilient to tidal flood risk in the event of future disasters.

This project was recommended in the Village of Lindenhurst Drainage Infrastructure Master Plan, funded through the Governor's Office of Storm Recovery (GOSR) with the Town of Babylon as Subrecipient. The project engineers evaluated the Village's entire drainage infrastructure inadequacies and identified targeted drainage capacity and flood improvements that, when implemented, would significantly lessen the risk of flooding to residents and emergency first responders.

The roadway improvements will reduce flood risk to the vulnerable population living near the waterfront on South 6th Street and enable emergency responders to assist and strengthen the Community's ability to recover following a major storm. The project will also reduce serious and immediate threats to the health and welfare of the neighborhood and Community.

Project Context:

This project is a separate project and does not rely on any other project that would trigger CDBG-DR requirements.

Beneficiaries/Public Benefit/Target Area:

This project will reduce the risk of flooding to Community transportation infrastructure and houses. The beneficiaries for this project include the residents living on 6th Street from 2nd Avenue to the end of the street at Strong's Creek. According to the 2006-2010 American Community Survey, the population of the Target Area is 1,710, 26.9% of whom qualify as low- and moderate-income individuals.

6th Street is a particularly low-lying area where tidal waters enter the existing drainage system or overtop the existing bulkhead and flood the neighborhood. Benefits of raising this portion of the road include:

Risk Reduction and Resiliency Benefits: The drainage system improvements will reduce episodic flooding and reduce the likelihood of the road flooding during a storm event. The reduced risk extends to private property in the neighborhood, reducing the likelihood of recurring property damage to residences and vehicles, as well as the risk of injury.

Health and Social Benefits: Maintaining clear roads will improve access for residents who may require shelter, supplies, or assistance. It will also improve access for recovery crews and equipment following a

PROJECT DESCRIPTION: Page 2 of 4

storm, improving emergency response times, and accelerating local recovery for all residents, including vulnerable populations. The project would improve the quality of life for property owners and their families by reducing the threat of flood impacts and increasing safety.

Economic Benefits: Economic benefits will include improvements in local property values and may include reduced recovery and reconstruction costs following future flooding events. There are approximately 37 residential properties on 6th Street that would benefit economically from the proposed road-raising project.

Recovery Rationale:

This project addresses an unmet recovery need from the following declared disaster(s):

- Superstorm Sandy
- Hurricane Irene

The Village of Lindenhurst is seeking CDBG-DR funds to improve the community's natural and engineered stormwater management and flood control systems and mitigate flood risk for residents and businesses during major storms.

This project directly addresses the impacts of Superstorm Sandy and Hurricane Irene. The community's stormwater management and drainage system failed to function during and after the storms when onstreet flooding caused access and egress issues for residents south of Montauk Highway including South 6th Street. This project responds to the issue by raising the level of 6th Street to reduce risk to residents and emergency responders by mitigating tidal surge, on street and on-site flooding in this residential area.

In the Village of Lindenhurst, the storm surge from Superstorm Sandy reached nearly six and a half feet. Structures along canals and the Great South Bay experienced the most severe damage. Some of these properties began contending with water the morning of the storm's high tide. As the storm intensified and the evening high tide approached, the scope of the threat became clear, as most roadways south of Montauk Highway, residences and businesses were flooded. Portions of Montauk Highway adjacent to the northern most canals were substantially flooded, cutting off access to critical facilities. Boats and debris from storm-battered bulkheads, docks and other structures were tossed on land, further damaging property along the Bay and the canals. Electricity and communications systems failed due to the water inundation.

Superstorm Sandy ravaged the Village with immense waves and storm surge that overwhelmed canals, creeks, and shoreline protection and produced up to five feet of floodwater, which lifted cars off streets and boats off moorings and pushed them into homes. Nearly all of the structures south of Montauk Highway flooded, with the most significant damages close to the Great South Bay. Tidal flooding during Hurricane Irene exacerbated storm sewer overflow conditions, resulting in flooding of low-lying areas throughout the community.

Residents also faced major health and safety risks. Backups from the sewer system and leaking fuel from disconnected oil tanks contaminated the already foul floodwaters in and around homes. Wind gusts knocked down many trees, disrupting power lines and leaving thousands without electricity or heat, some reportedly as long as two weeks.

PROJECT DESCRIPTION: Page 3 of 4

This project is critical to the community's long-term recovery from Superstorm Sandy. The project will directly improve the resiliency of a vulnerable area of the community to future storms and extreme tidal events. The project will also address potential impact of sea level rise. The roadway, which is likely to be closed and/or impassable during such events, may remain opened for evacuation and emergency vehicles.

Description of Construction Involved:

Construction will consist of raising the roadway on 6th Street in the Village of Lindenhurst from house number 869 to the end of the street at Strong's Creek and may include other street and drainage improvements as recommended by the engineer.

The level of any environmental review will be determined by the Governor's Office of Storm Recovery (GOSR), and the environmental review will be conducted and managed by GOSR, as NEPA/SEQRA Lead Agency. Engineering plans and an environmental assessment will be submitted to regulatory agencies for review and permit approval in accordance with federal, state, and local regulations.

Responsibility for Operations and Maintenance:

The Village of Lindenhurst will be responsible for operation and maintenance of the improvements.

Description of Acquisition Involved:

Acquisition of both temporary and permanent easements is anticipated for residences on 6th Street where the road will be raised. This project will not involve the relocation of these residents. The Village of Lindenhurst will comply with the Uniform Relocation and Assistance Act in acquiring property, easements, or rights-of-way.

Mitigation Plan:

The implementation of these recommendations will reduce risk to residents and emergency responders by mitigating on-street and on-site flooding in this residential area in the event of future extreme tidal and extreme weather events. Improvements and upgrades undertaken during this project will be designed for resilience in the face of sea level rise, and increasing frequency and duration of extreme whether events.

CDBG-DR Eligibility:

The Disaster Relief Appropriations Act, 2013 (Pub. L. 113–2, approved January 29, 2013) (Appropriations Act) makes available \$16,000,000,000 in Community Development Block Grant (CDBG) funds for necessary expenses related to disaster relief, long-term recovery, restoration of infrastructure and housing, and economic revitalization in the most impacted and distressed areas resulting from a major disaster declared pursuant to the Robert T. Stafford Disaster Relief and Emergency Assistance Act of 1974 (42 U.S.C. 5121 et seq.) (Stafford Act), due to Hurricane Sandy and other eligible events in calendar years 2011, 2012, and 2013.

PROJECT DESCRIPTION: Page 4 of 4

The project is a CDBG-DR eligible activity pursuant to Section 105(a)(2), Public Facilities and Improvements, of the Housing and Community Development Act (HCDA) which includes, the acquisition, construction, reconstruction, or installation (including design features and improvements with respect to such construction, reconstruction, or installation that promote energy efficiency) of public works, facilities (except for buildings for the general conduct of government), and site or other improvements.

HUD Matrix Code 03K – Street Improvements

CDBG-DR National Objective:

The national objective for this project is *urgent need*.

Pursuant to 24 CFR 570.483(d), activities under this project are "designed to meet community needs having a particular urgency," thus qualifying the project under the national objective of *urgent need*. As noted in the relevant HUD guidance, to comply with this national objective, an activity must be designed to alleviate existing conditions, which the local government certifies and the state determines:

- Pose a serious and immediate threat to the health or welfare of the community;
- Are of recent origin or recently became urgent;
- The community is unable to finance the activity on its own; and
- Other sources of funding are not available to carry out the activity.

Pursuant to FR-5696-N-01, HUD waived the certification requirements for this national objective for CDBG-DR funding. Instead, each grantee receiving an award under the Notice must document how all programs and/or activities funded under the *urgent need* national objective responds to a disaster-related impact. Grantees must reference in their action plan the type, scale, and location of the disaster-related impacts that each program and/or activity is addressing."⁵

The Village of Lindenhurst NY Rising Community Reconstruction Plan (March 2014)⁶ demonstrates that the project/activity meets the CDBG-DR national objective of urgent need.

⁵ Federal Register, Vol. 78, No. 43 issued Tuesday, March 5, 2013.

⁶ This project is based on the following project profile from the Village of Lindenhurst NY Rising Community Reconstruction Plan (March 2014: Comprehensive Drainage Infrastructure Master Plan and Phase I Repairs; pp. 64-67; and Lindenhurst Village South Storm Water Drainage System Phase II Improvements; pp. 68-72.) https://stormrecovery.ny.gov/sites/default/files/crp/community/documents/lindenhurst_nyrcr_plan.pdf.

ARCHITECT/ENGINEER'S COST ESTIMATE	
Estimated Number of Parcels to be Acquired:	Not Applicable
Anticipated Approvals/Permits to be Acquired:	Not Applicable

PROJECT BUDGET

VILLAGE OF LINDENHURST DRAINAGE IMPROVEMENTS: ROAD COST ESTIMATE	RAISING
Budget Line Item	Total
Design Services	\$143,347.00
Construction (including a 15% contingency)	\$955,650.00
Project Delivery Costs	\$66,313.00
Total Project Cost:	\$1,165,310.00

The cost estimate in this application is less than the cost estimate in the pre-application due to removal of the Road Raising project as a separate CDBG-DR application and the inclusion of project delivery costs requested by the Village of Lindenhurst.

Applicant/Recipient

U.S. Department of Housing and Urban Development

OMB Approval No. 2510-0011 (exp. 8/31/2009)

Page 18

Disclosure/Update Report		an bevelopine			
Instructions (See Public Reporting Statement ar	nd Priv	acy Act State	ment and detailed	instru	ctions on page 2.)
• •		-	Initial Report <u>X</u>		r an Update Report
Applicant/Recipient Name, Address, and Phone (include ar Mayor Michael A. Lavorata	rea code	e):			ocial Security Number or nployer ID Number:
Village of Lindenhurst 430 South Wellwood Avenue					11-2103230
Lindenhurst, NY 11757					
Phone: (631) 957-7500					
3. HUD Program Name		_			nount of HUD Assistance equested/Received
Community Development Block Grant – Disasto	er Rec	overy Progran	n		\$1,165,310.00
5. State the name and location (street address, City and State	e) of the	project or activity	<i>r</i> :		
Village of Lindenhurst Drainage Improvements: Road F	Raising	, 6th Street, Lin	denhurst, NY 11757		
Part I Threshold Determinations 1. Are you applying for assistance for a specific project or act These terms do not include formula grants, such as public housing operating subsidy or CDBG block grants. (For furth information see 24 CFR Sec. 4.3).	-	jurisdiction of this application Sep. 30)? Fo	f the Department (HUD on, in excess of \$200,0 or further information, s) , invol 00 durir	eive assistance within the ving the project or activity in ng this fiscal year (Oct. 1 - FR Sec. 4.9
_ <u>X</u> _YesNo		_ <u>X</u> _ Yes	No		
Part II Other Government Assistance Prov Such assistance includes, but is not limited to, any gra Department/State/Local Agency Name and Address	nt, Ioa	-	•	yment	
Note: Use Additional pages if necessary.)		1			
 All developers, contractors, or consultants involved in the project or activity and Any other person who has a financial interest in the project he assistance (whichever is lower). Alphabetical list of all persons with a reportable financial interest in the project or activity (For individuals, give the last name first) 	ject or a			t that ex	
Note: Use Additional pages if pages and					
Note: Use Additional pages if necessary.) Certification Warning: If you knowingly make a false statement on this forn United States Code. In addition, any person who knowingly ar disclosure, is subject to civil money penalty not to exceed \$10,000 Signature:	nd mate	rially violates any	required disclosures of	of inform	nation, including intentional no
Michael A. Lavorata, Mayor, Village of Lindenhurs	st				



	Duplication o	Appendix A of Benefits Certification(s)
Template Revised on: 3/1/17	LI Version 06/21/2017	Page 20



ANDREW M. CUOMO Governor

LISA BOVA-HIATT
Executive Director

NY Rising Community Reconstruction Program <u>DUPLICATION OF BENEFITS QUESTIONNAIRE</u>

Subrecipient:	t: Village of Lindenhurst			
Project Name:	Village of Lindenhurst Drainage Improvements: Road Raising			

Federal regulations require a duplication of benefits (DOB) analysis for projects receiving U.S. Department of Housing and Urban Development (HUD) Community Development Block Grant-Disaster Recovery (CDBG-DR) support to ensure that the Program Participant does not receive more funds for a project than are needed. The Program Participant must report all assistance they have received for a project from such sources as insurance, Small Business Administration (SBA), Federal Emergency Management Agency (FEMA), and other local, State, or Federal programs, and private or nonprofit charitable organizations. Any funds received from these sources for this project must be considered when the amount of the CDBG-DR grant is determined. While inclusion in a long-term capital plan does not constitute a DOB, if a project has been included in the Program Participant's annual budget, it may be considered a DOB. CDBG-DR is a funding source of last resort, and should funds become available for a project in the future such that some or all of the CDBG-DR funds budgeted for the project would constitute a duplication of benefits, those CDBG-DR funds will be disallowed or, if outlaid, must be returned to the Governor's Office of Storm Recovery (GOSR). Please consult with GOSR staff if you have any questions regarding whether a potential DOB exists. Please use the chart below to describe funds the Program Participant has received and/or committed for the project.

FUNDS RECEIVED OR BUDGETED FOR THE PROJECT

SOURCE OF FUNDS	Amount received for the project	Additional funds expected
FEMA		
Other Federal Agencies (Describe)		
State Agencies		
Budgeted Program Participant Funds (Annual Budget)		

SOURCE OF FUNDS	Amount received for the project	Additional funds expected
Private Insurance		
National Flood Insurance		
Nonprofit Organizations (Describe)		
Other Funds (Describe)		
TOTAL		

Documents Needed:

Along with this form, please provide documents that show the amounts received for the project from each source listed above. Note: All documents, including Program Participant budgets, must be retained and produced for review at the request of GOSR or HUD.

CERTIFICATION:

I certify that the information provided in this questionnaire is true and accurate to the best of my ability. I understand that if this information is not correct, it may affect the amount of any grant I may receive or may lead to the recapture of disbursed funds by GOSR and/or HUD.

Village of Lindenhurst
Program Participant
Signature of Authorized Certifying Official
Michael A. Lavorata, Mayor
Printed Name of Authorized Certifying Official
Date

<u>WARNING</u>: The information provided on this form is subject to verification by the State of New York and the Department of Housing and Urban Development (HUD) at any time. Title 18, Section 1001 of the U.S. Code states that knowingly and willingly making a false or fraudulent statement to a department of the United States Government can result in termination of assistance and civil and criminal penalties.

Governor's Office of Storm Recovery NY Rising Community Reconstruction Program Duplication of Benefits

Subrecipient:	Village of Lindenhurst
Project Name:	Village of Lindenhurst Drainage Improvements: Road Raising

Calculation of CDBG-DR Award

1.	Identify Subrecipient's total need prior to any assistance (e.g., reconstruction cost estimate)		\$1,165,310.00
2.	Identify all potentially duplicative assistance: a. Insurance b. FEMA Public Assistance funds for Permanent Work		
	c. Other		\$0.00
		Subtotal	\$0.00
3.	Deduct assistance determined to be duplicative		\$0.00
4.	Maximum Eligible Award (Item1 less Item 3)		\$1,165,310.00
5.	Program Cap (if applicable)		N/A
6.	CDBG-DR Award (lesser of Items 4 and 5)		\$1,165,310.00
Prepai	rer's Signature:		Date:

		Appendix B:
Proof o	of Publication of Public Notice Requesting Submission of App	Public Comment on lication for Funding
	Record o	of Public Comments
Template Revised on: 3/1/17	7 LI Version 06/21/2017	Page 24

Public Notice

New York State CDBG-DR Application Available for Review

The Village of Lindenhurst announces that it intends to submit an application for New York State Community Development Block Grant-Disaster Recovery (CDBG-DR) Program funds on or about _______ for the following project:

Village of Lindenhurst Drainage Improvements: Road Raising

Activity: The Village of Lindenhurst is requesting Community Development Block Grant – Disaster Recovery (CDBG-DR) funding to raise a portion of 6th Street within the Village of Lindenhurst, NY, 11757.

Objective: The project is intended to reduce the risk of road flooding during future extreme tidal and extreme weather events and preserve access for emergency responders and an evacuation route for residents.

Location: Village of Lindenhurst, Town of Babylon, Suffolk County, NY

Amount: \$1,165,310.00 for Design, Construction, and Project Delivery costs.

A copy of the application will be available for review at The Village of Lindenhurst, Village Hall, 430 South Wellwood Avenue, Lindenhurst, NY 11757 during normal business hours.

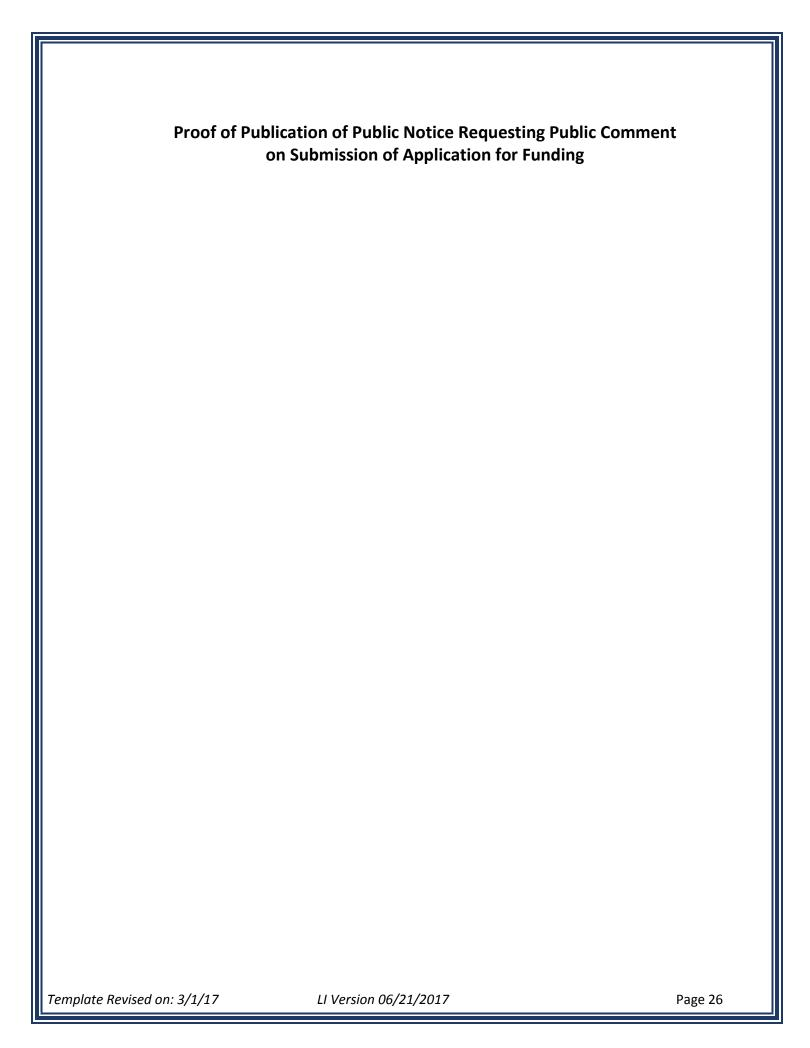
All citizens, particularly persons of low- and moderate-income and residents of blighted areas, as well as those affected by the project are encouraged to submit their comments, views and proposals by

(this date must allow for a review period of a minimum of seven days prior to application submittal) to the Town at the following address:

ATTN:

Michael A. Lavorata, Mayor Village of Lindenhurst 430 South Wellwood Avenue Lindenhurst, NY 11757

Additional information regarding the availability and use of CDBG-DR funds is available upon request.



Record of Public Comments

The Application was advertised From $\frac{XX/XX/201}{7} - \frac{YY/YY/201}{7}$ in the following publications:

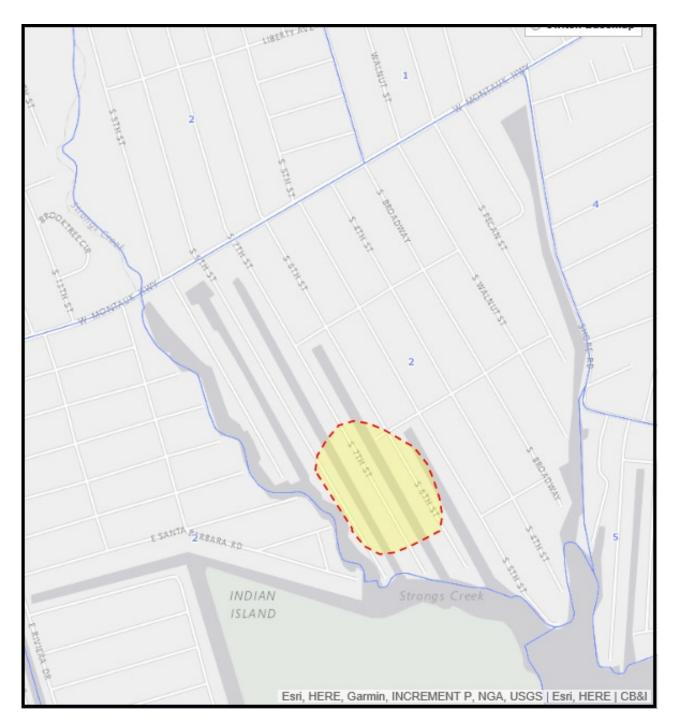
- Publication 1
- Publication 2

The following comments were received by the Village of Lindenhurst:

- 1) Comment
- 2) Comment
- 3) Comment
- 4) Comment

		Appendix C: oups and LMI Calculation Activity Beneficiary Form
Template Revised on: 3/1/17	LI Version 06/21/2017	Page 28

Village of Lindenhurst Drainage Improvements: Road Raising Selected Block Groups



Data Sources: Low-and moderate-income persons for area benefit activities were determined using the 2006-2010 American Community Survey.

Village of Lindenhurst Drainage Improvements: Road Raising LMI Calculation

Village of Lindenhurst Drainage Improvements: Road Raising **LMI Calculation COUNTY** LOWMOD TRACT BLKGRP **GEOID** LMI MOD LOW **MEDIUM** UNIV **NAME** Suffolk County 361031241022 124102 1,710 460 165 295 675

Total Population: 1710

Total LMI: 460

Total Percentage: 26.9%

26.90% 9.65% 17.25% 39.47%
LMI MOD LOW MEDIUM

White: 95.0%

Black or African American: 0.9%

American Indian or Alaskan Native: 0.4%

Asian: 1.2%

Native Hawaiian or Pacific Islander: 0.0%

Other: 2.6%

Hispanic or Latino: 5.2%

Data Sources:

Low-and moderate-income persons for area benefit activities were determined using the 2006-2010 American Community Survey.

Percentages for race and ethnicity for area benefit activities were determined using the Census 2010 SF-1 100% data, Tables P3-Race and P4-Hispanic or Latino Origin.